



Characteristics of thermals as identified using Doppler lidar and microwave radiometer data

Prof. Chris Collier

Dr. Fay Davies

Dr. Jenny Davis

Dr. Guy Pearson

Halo Photonics Doppler lidar and Radiometer Physics GmbH radiometer

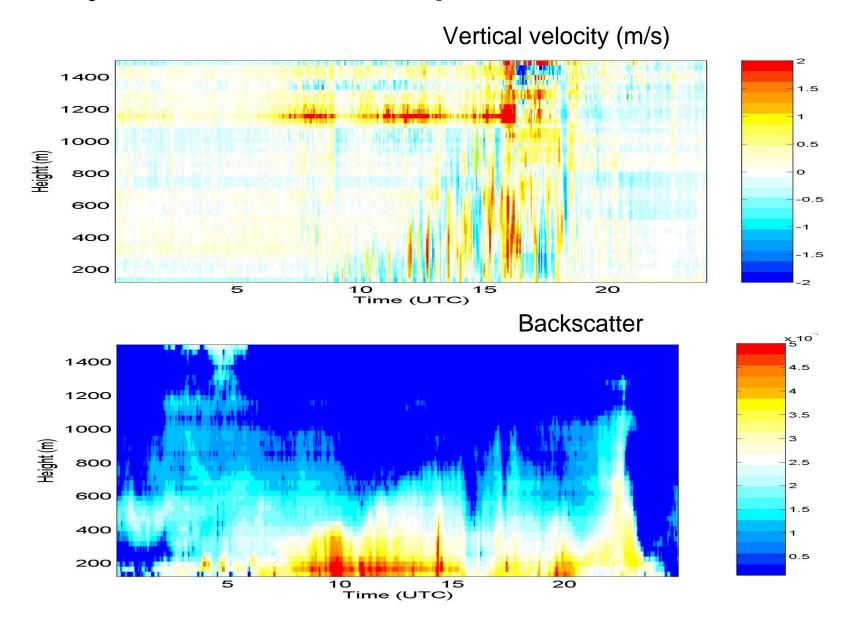


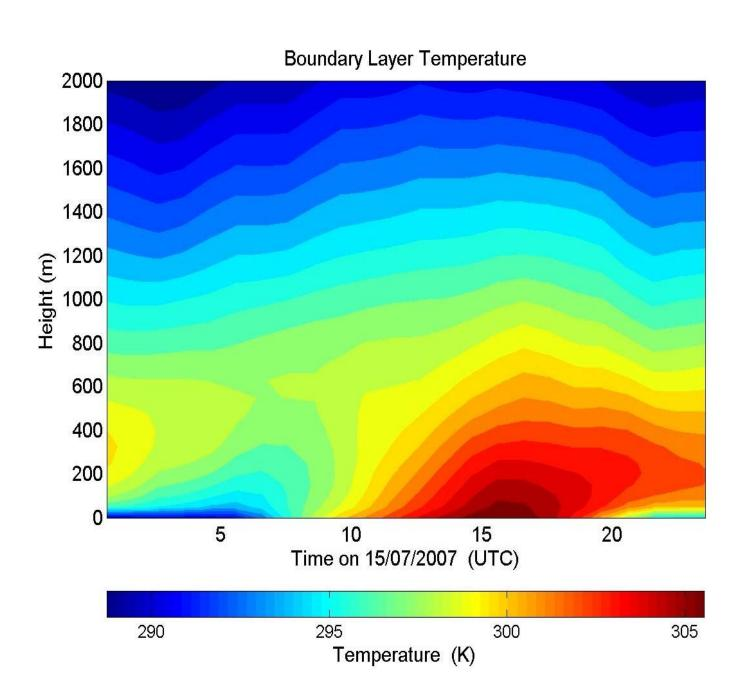
Data availability

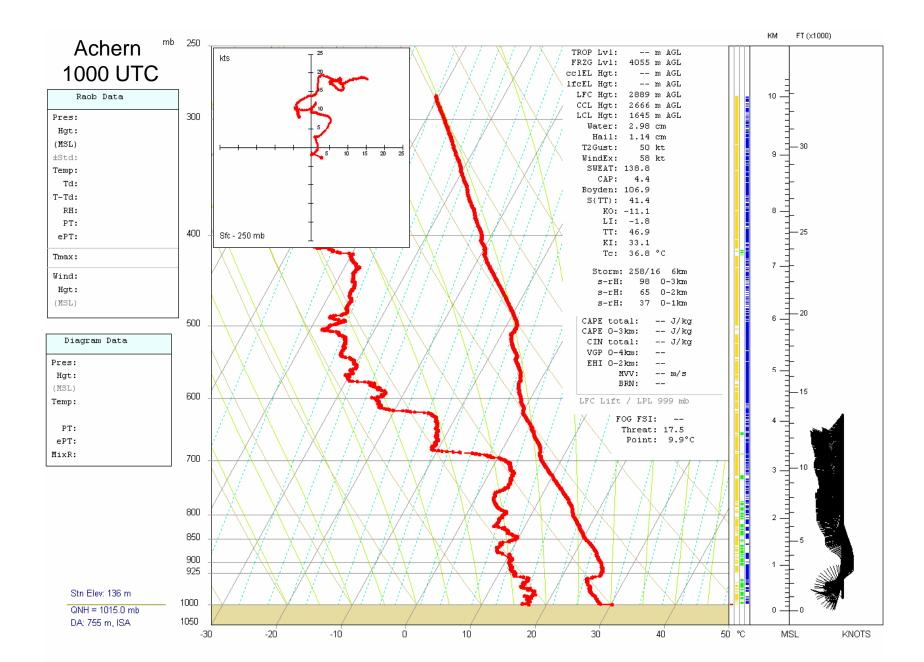
University of Salford Doppler Lidar

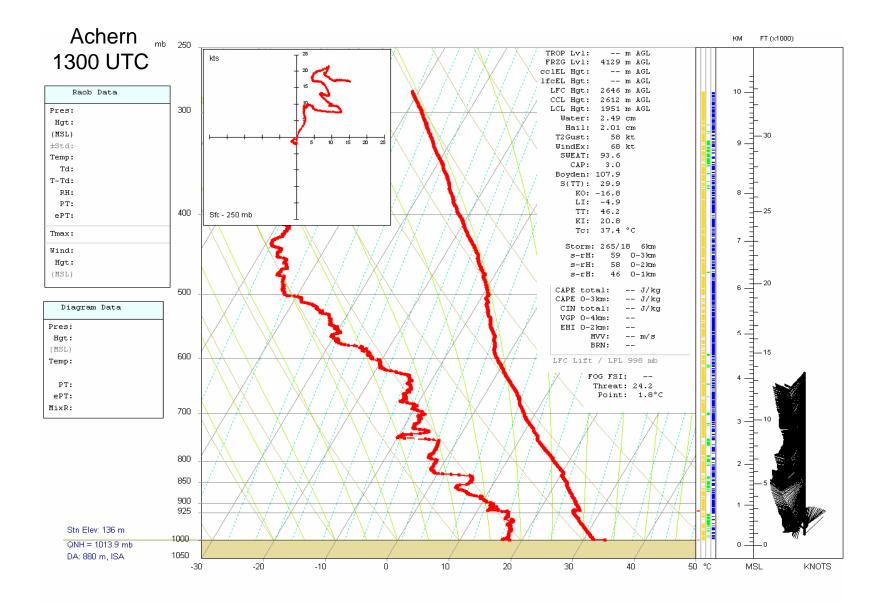
- Switched On: 13/06/2007 at 14:30 UTC
- Switched Off: 16/08/2007 at 09:00 UTC
- Non Functional:
- From 14:00 UTC on 25/06/2007 to 00:00 on 26/06/2007. Then vertically pointing only from 00:00 to 14:00 on 26/06/2007: because of lightening strike.
- From 15:00 to 17:00 on 28/06/2007 due to problems with electronic interference with power supply.
- From 9:00 on 29/06/2007 to 21:00 on 30/06/2007 due to problems with electronic interference with power supply as previous day.
- From: 3:00 UTC on 09/08/2007 to 16:00 UTC on 11/08/2007 due power failure leading to software problem;
- University of Salford RPG Microwave Radiometer
- Switched On: 13/06/2007 at 10:30 UTC
- Switched Off: 15/08/2007 at 23:00 UTC
- No gaps in data but initial analysis shows some problems with excessive condensation on radome screen during the mornings. This was noted on the 28th July and subsequent to this the screen was dried each morning.
- Data upload:
- Radiometer intercomparison being done by Susanne Crewell (Uni of Koeln) and water valour line, oxygen line and boundary layer brightness temp data has been sent to Susanne who will upload these on the database. Other data is not yet in NetCDF format.
- Data Analysis:
- Only preliminary quick look done so far.

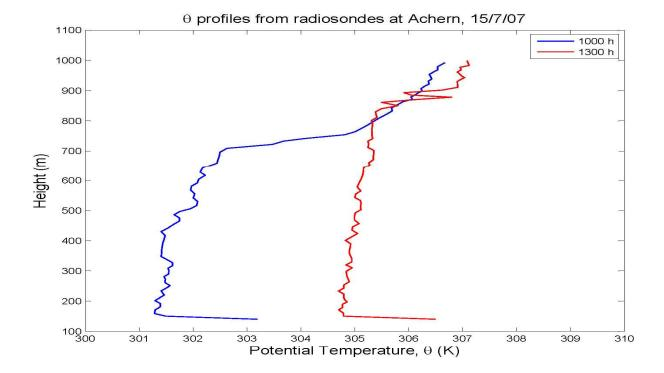
15 July 2007: development of thermals



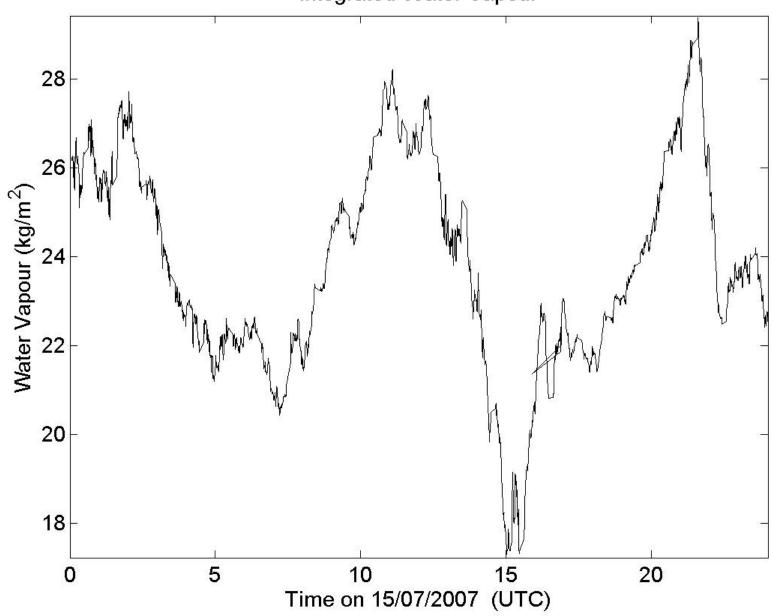




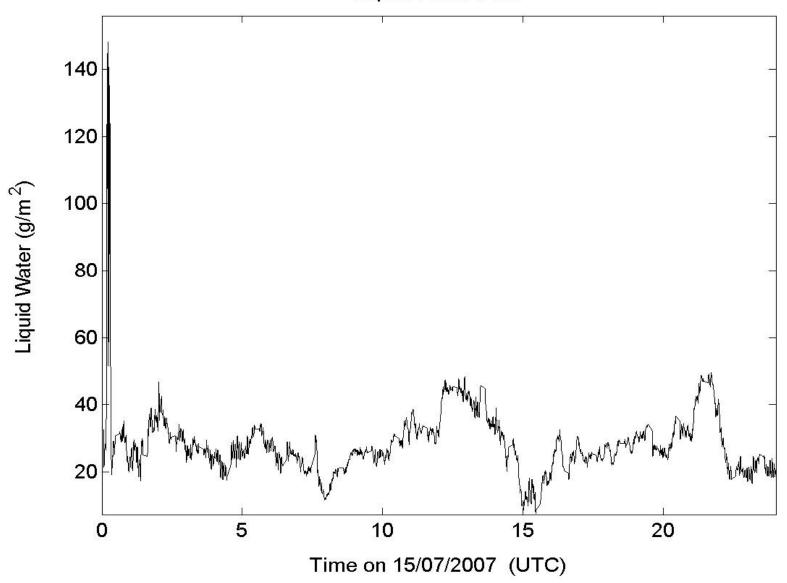




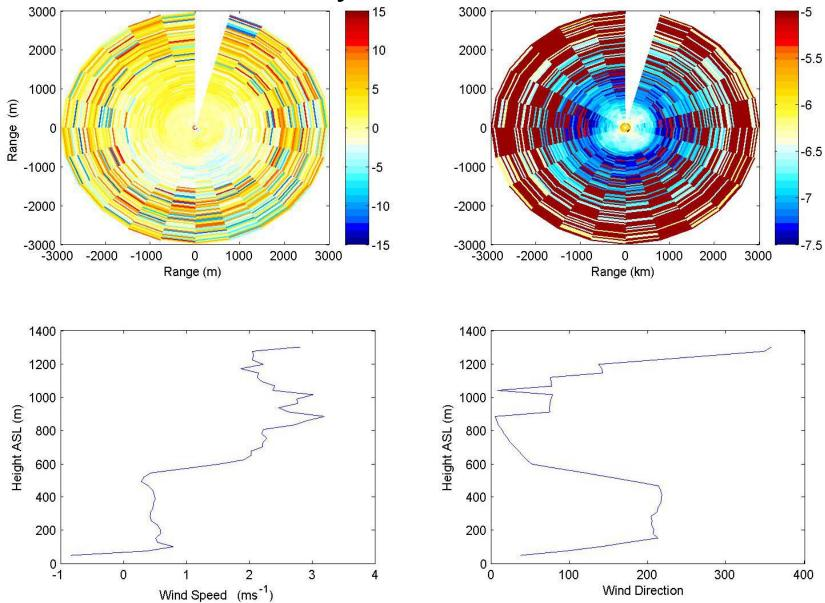
Integrated Water Vapour

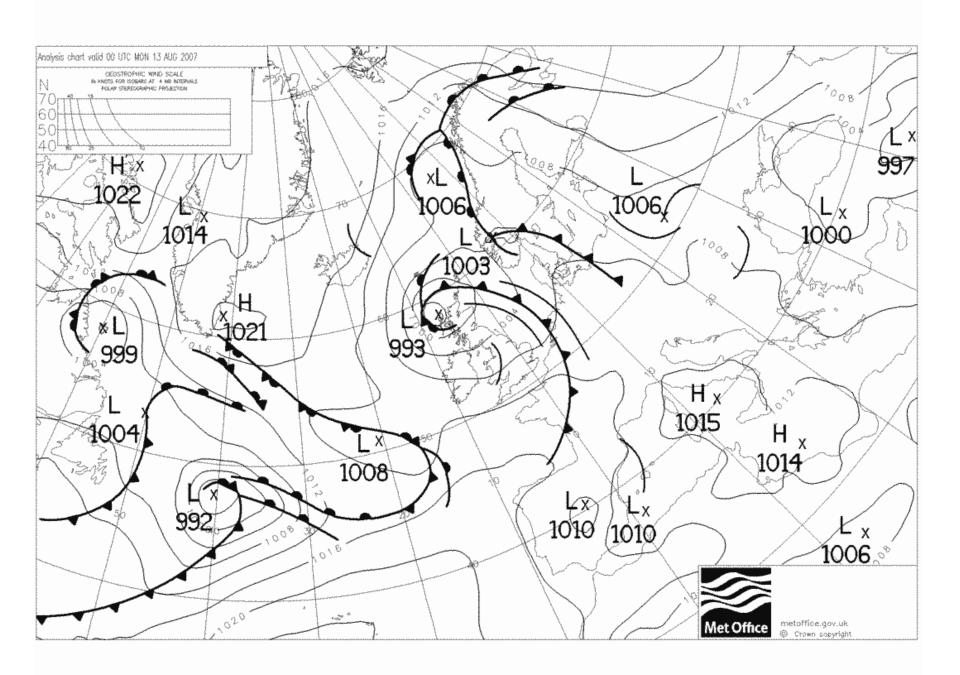


Liquid Water Path

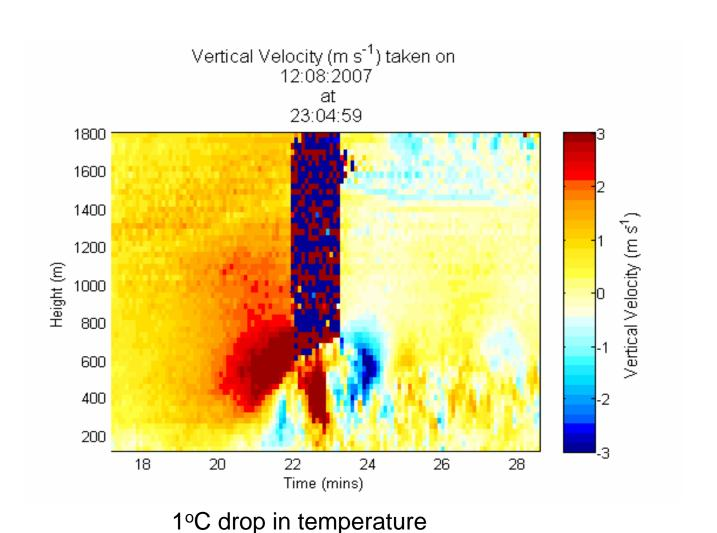


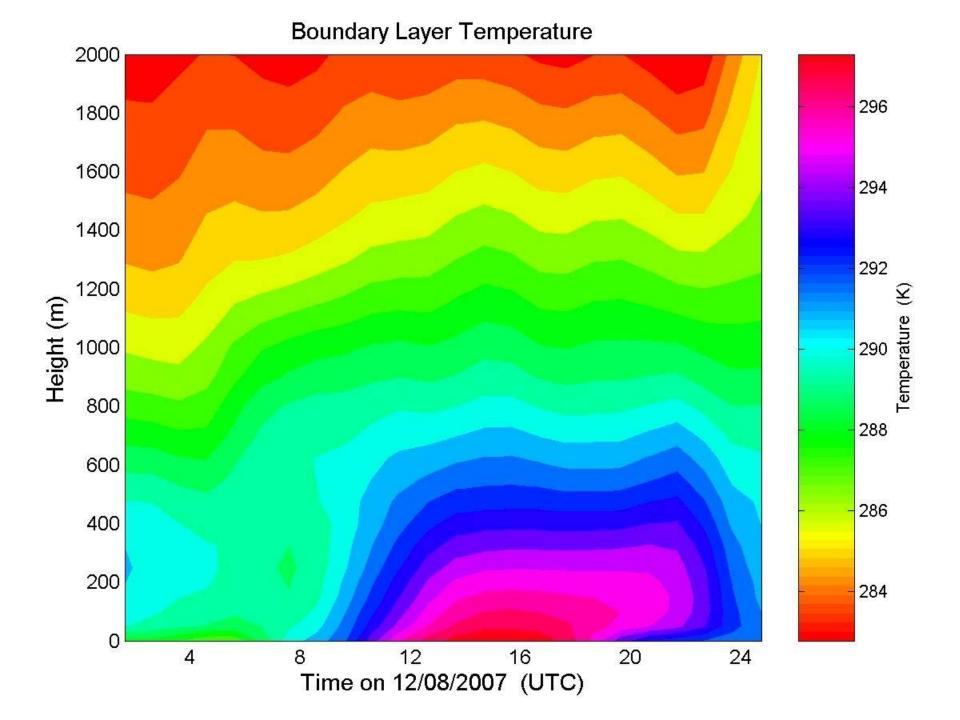
15 July 2007 11UTC

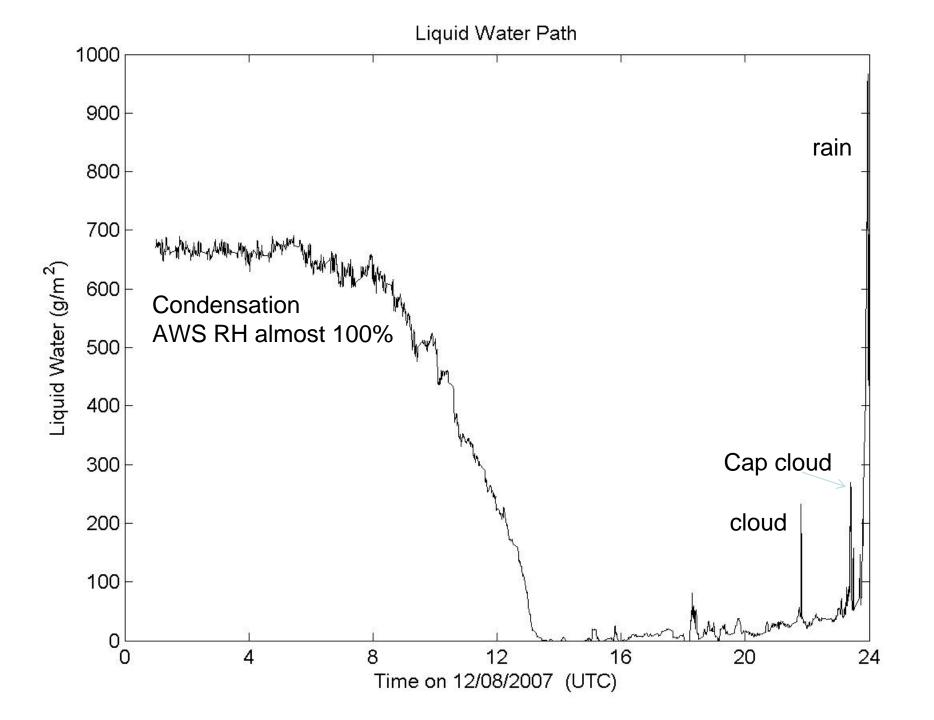




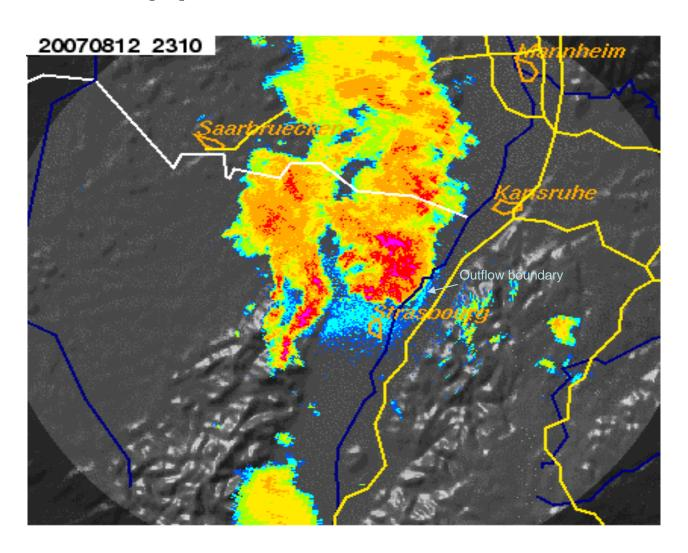
12 August 2007: density current thunderstorm outflow



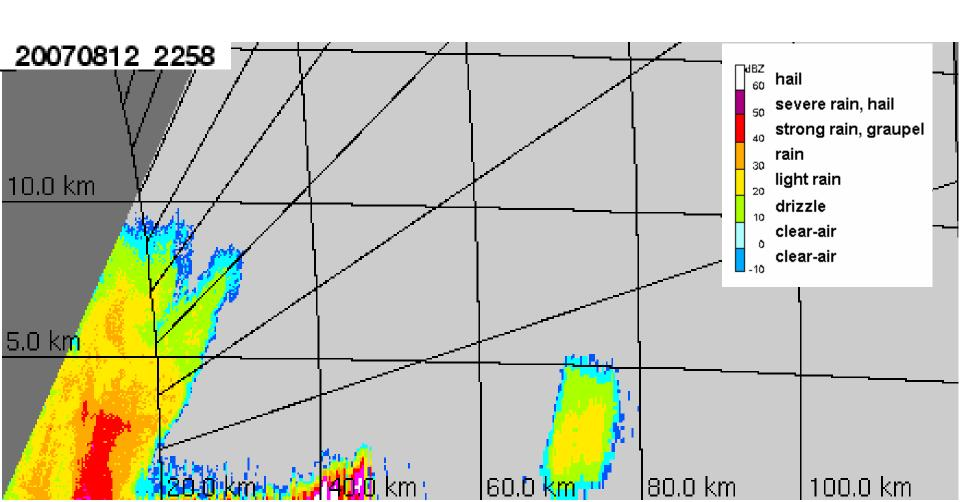




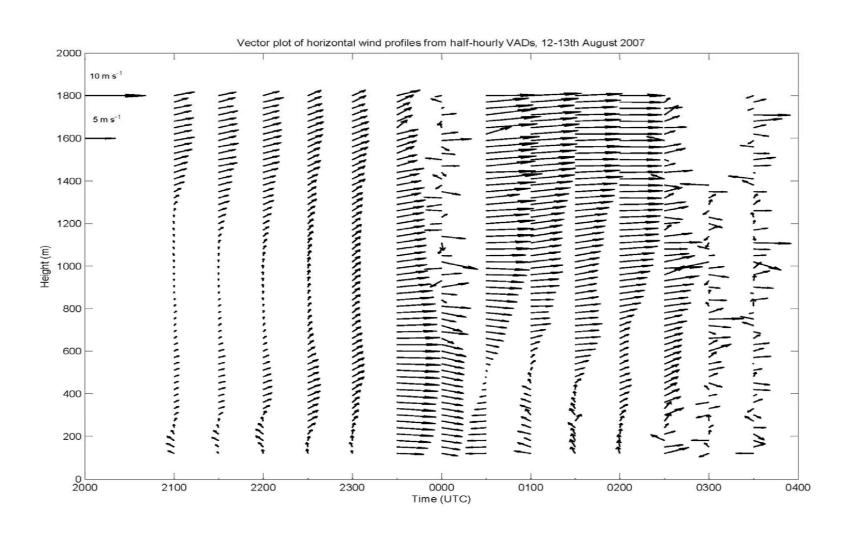
POLDIRAD polarisation diversity Doppler C-band radar



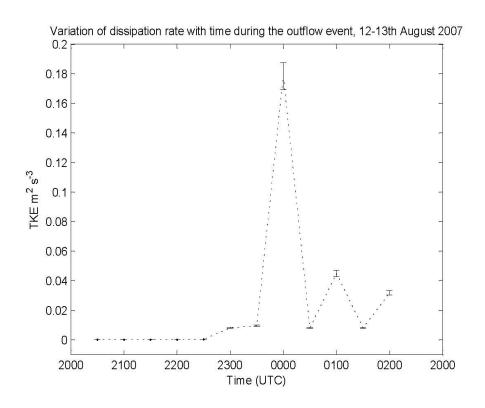
DLR Poldirad (Waltenheim-sur-zorn) - RHI towards the Supersites Achern (36 km), Hornisgrinde (46 km) and AMF (62 km).



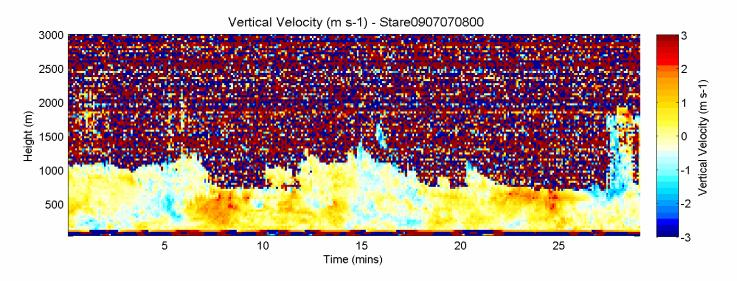
Vertical profiles of horizontal wind velocity before, during and after the passage of the thunderstorm outflow derived from Doppler lidar

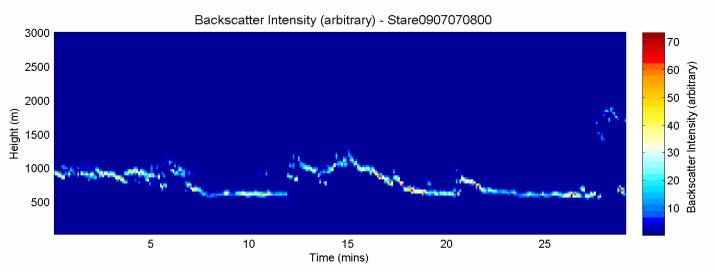


Turbulent kinetic energy dissipation rate

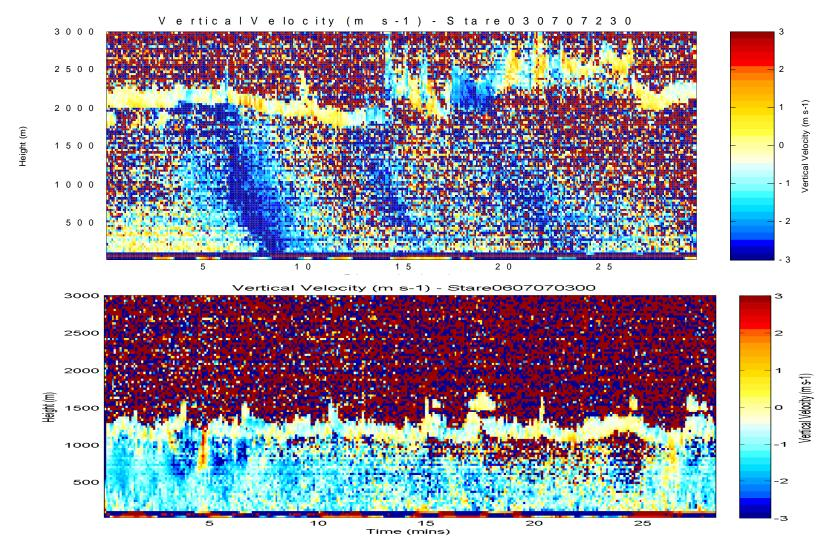


8 July 2007 08 UTC





3 (0230) and 6 (0300) July 2007



30 July 2007

